

### 2024 School Sport Nationals Gold Coast, Queensland Master Maps

# 2024 School Sport Games

**July 24 – August 3, 2024** 







## **Bond University**

# Rugby Club House – Officals Meeting





## **Bond University Access Map**

#### **LEGEND**



Field of play



Car Park



Pick up/drop off



Bus Stop



Entrance to the venue

#### Address:

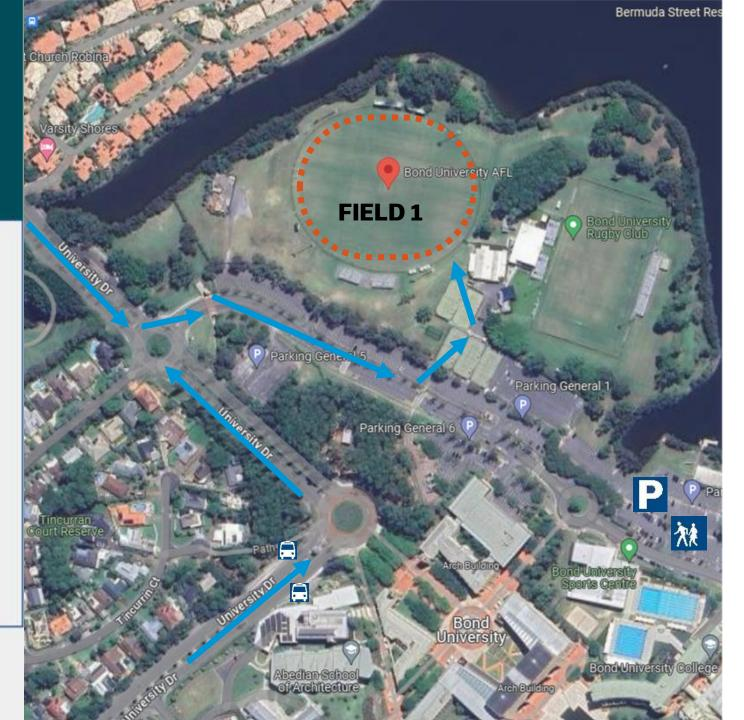
Bond University AFL 14 University Drive Robina Queensland 4226

#### **Google Maps Link:**

https://maps.app.goo.gl/gUT7s 4XWMLrS7QUs5









## Broadbeach

## Australian Football







## **Broadbeach Access Map**

#### LEGEND



Field of play



Car Park



Jai i ai k



Drop off/Pick up zone



Bus Stop



Entrance to the Venue

#### Address:

23 Dunlop Ct Mermaid Waters Queensland 4218

#### Google Maps Link:

https://maps.app.goo.gl/m4Hvb qvJkt8pvRMu6









#### Broadbeach Site Map

#### LEGEND



Field of play



Tournament control area



Accreditation checks



Access to the Venue



Sports Medicine Australia



Warm up Area




**Drinking Water** 



Canteen/Clubhouse



Toilets









## Carrara AFL Club

## Australian Football







## Carrara AFL Club Access Map

#### **LEGEND**



Field of play



Car Park



Drop off/Pick up zone



Bus Stop



Entrance to the Venue

#### Address:

Carrara Saints FC Nielsens Road Gold Coast Queensland 4211

#### **Google Maps Link:**

https://maps.app.goo.gl/GVLPLcgdQbMB7EjN6









#### **Carrara AFL Club Site Map**

#### LEGEND



Field of play



Tournament control area



Accreditation checks



Access to the Venue





Sports Medicine Australia



Warm up Area



**Drinking Water** 



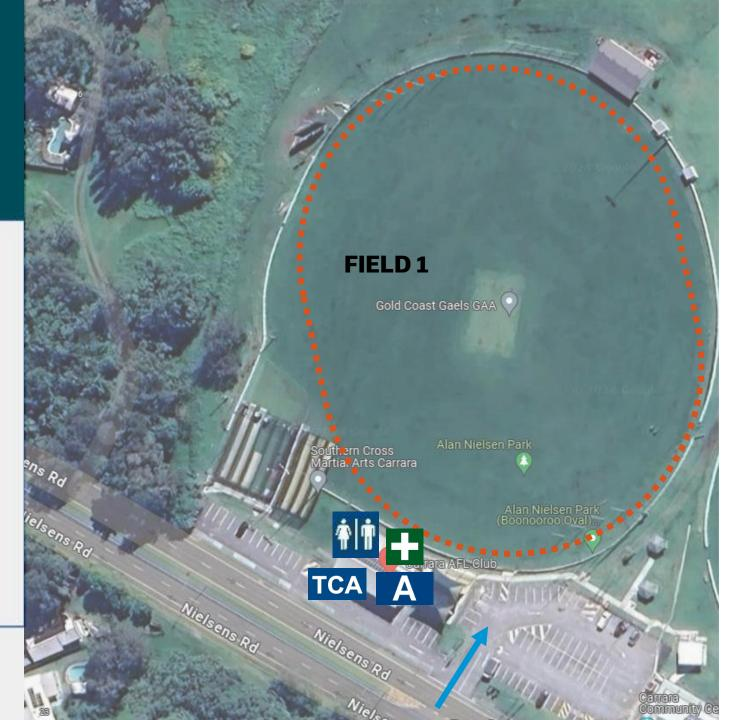
Canteen/Clubhouse



Toilets









## Robina

## Australian Football







#### Robina Access Map

#### LEGEND



Field of play



Car Park



Drop off/Pick up zone



Bus Stop



Entrance to the Venue

#### Address:

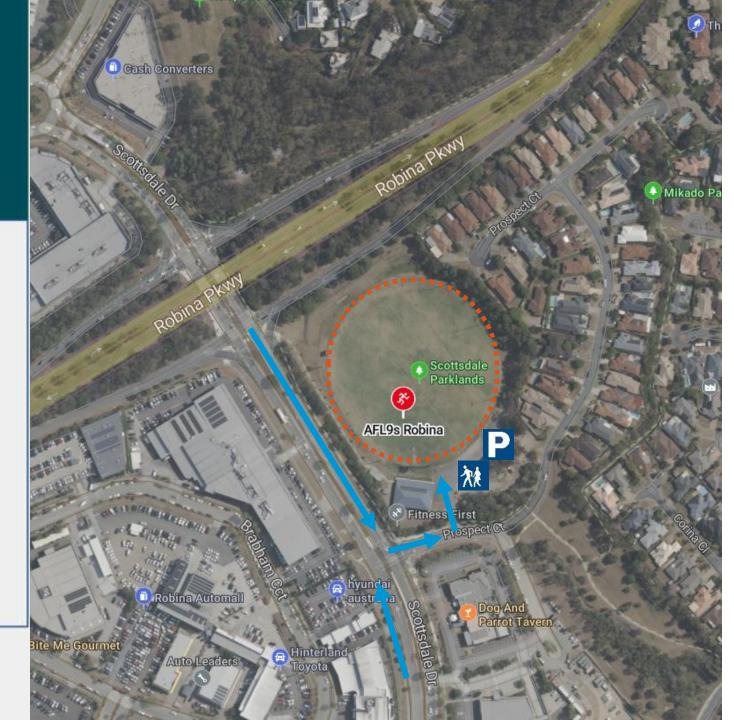
Corner of Scottsdale Drive & Prospect Court Gold Coast QLD 4226

#### Google Maps Link:

https://maps.app.goo.gl/QJS5Q wW3KurBBunw5









#### Robina Site Map

#### LEGEND



Field of play



Tournament control area



Accreditation checks



Access to the Venue



Sports Medicine Australia



Warm up Area



**Drinking Water** 



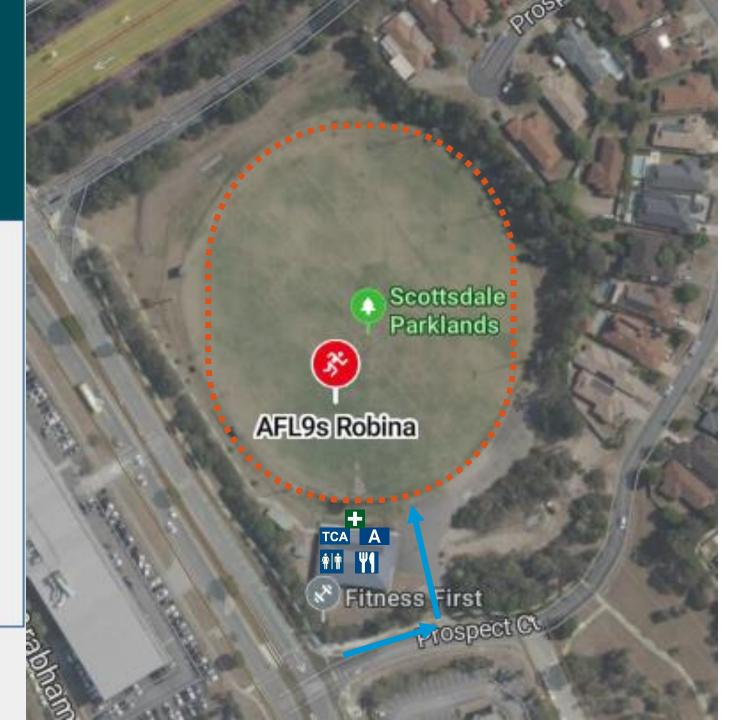
Canteen/Clubhouse



Toilets









## Southport Sharks

Australian Football







## **Southport Sharks Access Map**

#### **LEGEND**



Field of play



Car Park



Pick up/drop off



Bus Stop



Entrance to venue

#### Address:

Southport Sharks Corner Olsen and, Musgrave Ave Southport QLD 4215

#### **Google Maps Link:**

https://goo.gl/maps/jPiiiedRhHwvnE MK8









#### **Southport Sharks Site Map**

#### **LEGEND**



Field of play



Tournament control area



Accreditation checks



Car Park



Sports Medicine Australia



Food & Drinks



Toilets & Changerooms



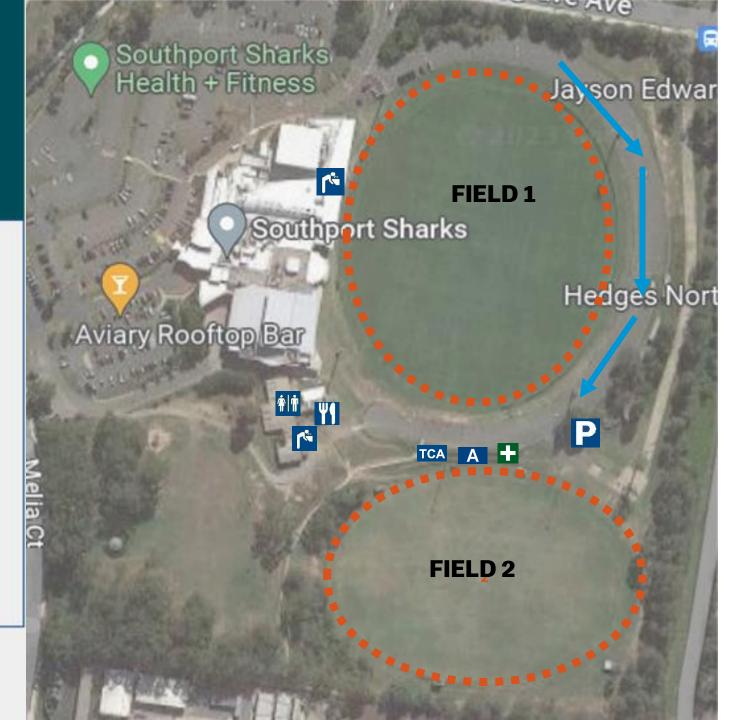
**Drinking Water** 



Access to venue









## **Surfers Paradise**

Australian Football







### **Surfers Paradise Access Map**

#### **LEGEND**



Field of play



Car Park



Drop off/Pick up zone



Bus Stop



Entrance to the Venue

#### Address:

Surfers Paradise AFC Kallibr Homes Oval 119 Ashmore Rd Benowa QLD 4217

#### **Google Maps Link:**

https://maps.app.goo.gl/cSEAuZ bRs94WoP4G7









## **Surfers Paradise Site Map**

#### LEGEND



Field of play



Tournament control area



Accreditation checks



Access to the Venue



Sports Medicine Australia



Warm up Area



**Drinking Water** 



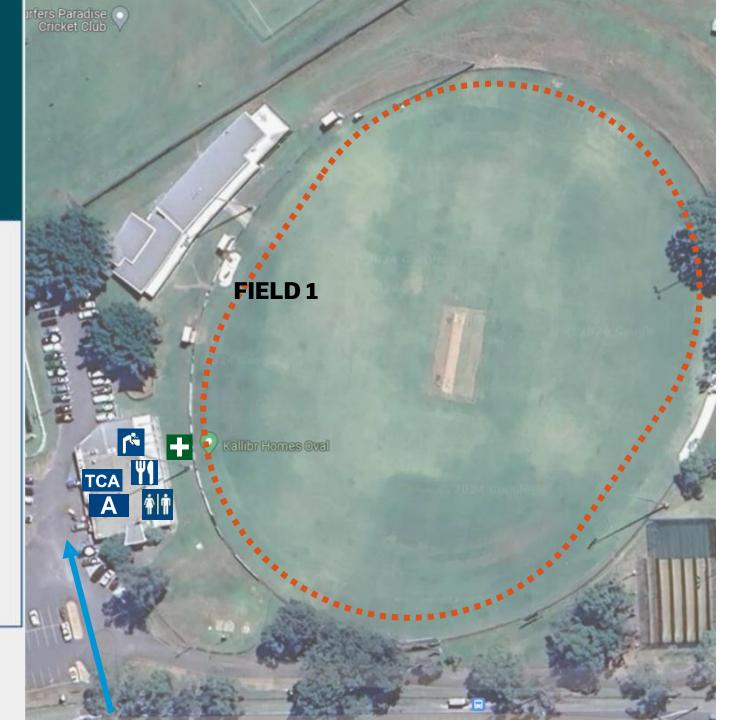
Canteen/Clubhouse



Toilets









# Gold Coast Sport & Leisure Centre

Basketball & Netball







## GC Sport and Leisure Centre Access Map

#### LEGEND



Field of play



Car Park



Drop off/Pick up zone



Bus Stop



Entrance to the Venue

#### Address:

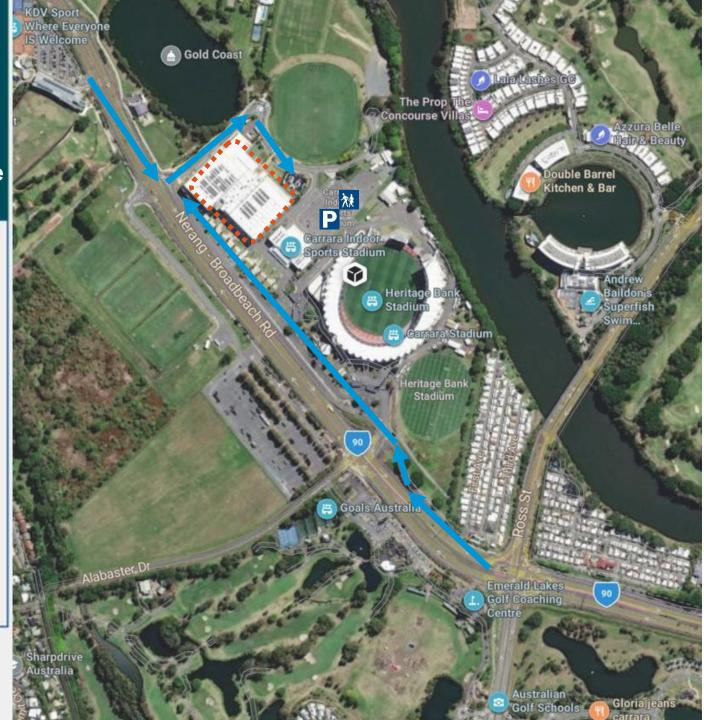
296 Nerang Broadbeach Rd Carrara QLD 4211

#### **Google Maps Link:**

https://maps.app.goo.gl/aA2K1jf VKkeqEePf7









#### **GC Sport and Leisure Centre Site Map (B-ball and Netball)**

#### **LEGEND**

Field of play (Basketball)



Field of play (Netball)



Tournament control area



Accreditation checks



Access to the Venue



Sports Medicine Australia



Warm up Area



**Drinking Water** 



Canteen/Clubhouse



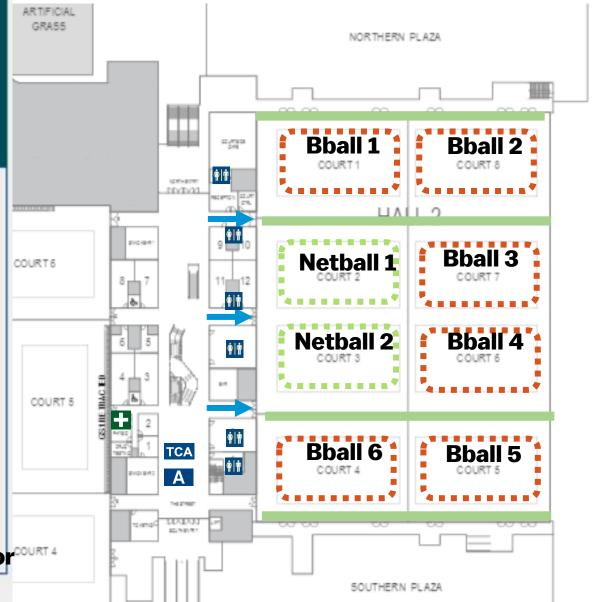
Toilets

Spectators (mezzanine)

Ground Floor COURT 4









#### **GC Sport and Leisure Centre Site Map (B-ball and Netball)**

#### **LEGEND**



Field of play (Basketball)



Field of play (Netball)



Tournament control area



Accreditation checks



Access to the Venue



Sports Medicine Australia



Warm up Area



**Drinking Water** 



Canteen/Clubhouse



Toilets

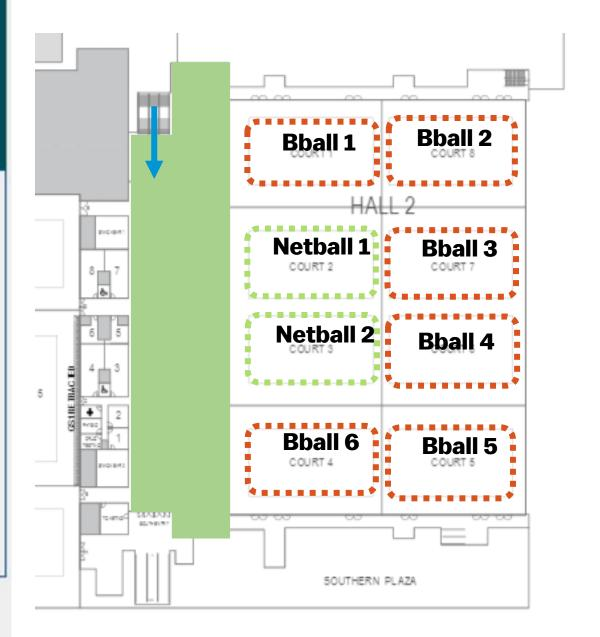


Spectators (mezzanine)

Floor 1









## Gold Coast Hockey Centre

Hockey







#### Gold Coast Hockey Centre Access Map

#### LEGEND



Field of play



Car Park



Drop off/Pick up zone



Bus Stop



Entrance to the Venue

#### Address:

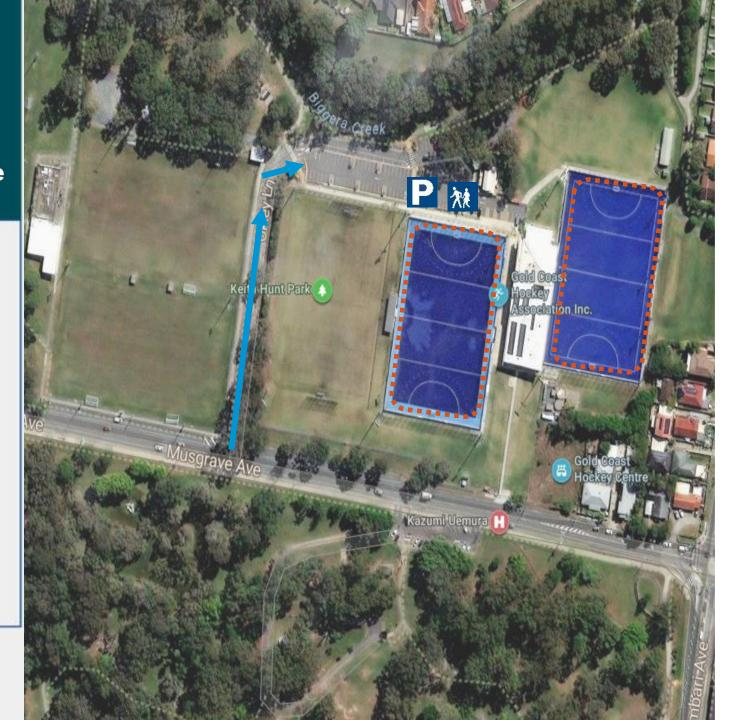
123/125 Musgrave Ave Labrador QLD 4215

#### Google Maps Link:

https://goo.gl/maps/wB3kymzw Lts8koBA6









#### Gold Coast Hockey Centre Site Map

#### **LEGEND**



Field of play



Tournament control area



Accreditation checks



Access to the Venue



Sports Medicine Australia



Warm up Area



**Drinking Water** 



Canteen/Clubhouse



Toilets









# Coomera Indoor Sports Centre

Netball







### **Coomera Sports Park Access Map**

#### **LEGEND**



Field of play



Car Park



Drop off/Pick up zone



Bus Stop



Entrance to the Venue

#### Address:

53 Beattie Rd Coomera QLD 4209

#### Google Maps Link:

https://goo.gl/maps/hBQHfyq3d 6V4qQLx6









#### Coomera Indoor Sports Centre Site Map

#### **LEGEND**



Field of play



Tournament control area



Accreditation checks



Access to the Venue



Sports Medicine Australia



Warm up Area



**Drinking Water** 



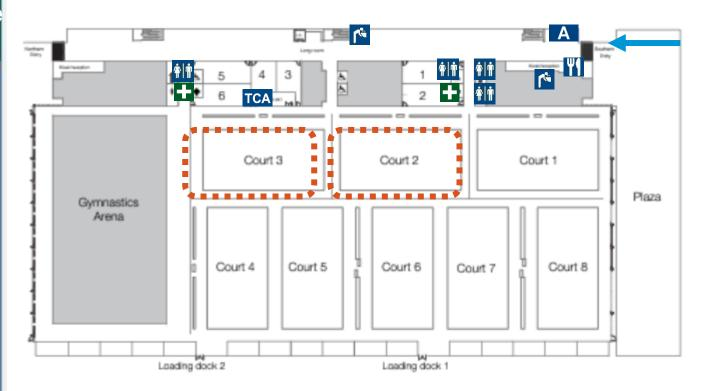
Canteen/Clubhouse



Toilets









# Meakin Park Slacks Creek

Softball







#### LEGEND



ENTRANCE



STREET PARKING



**PARKING LOT** 









#### LEGEND



CANTEEN



FIRST AID



**FIELD OF PLAY** 



TOILETS



**TOURNAMENT CONTROL** 









# Gold Coast Aquatic Centre

Swimming







### **Crown Plaza Access Map**

#### **LEGEND**



Field of play



Car Park



Drop off/Pick up zone



**Bus Stop** 



Entrance to the Venue

#### Address:

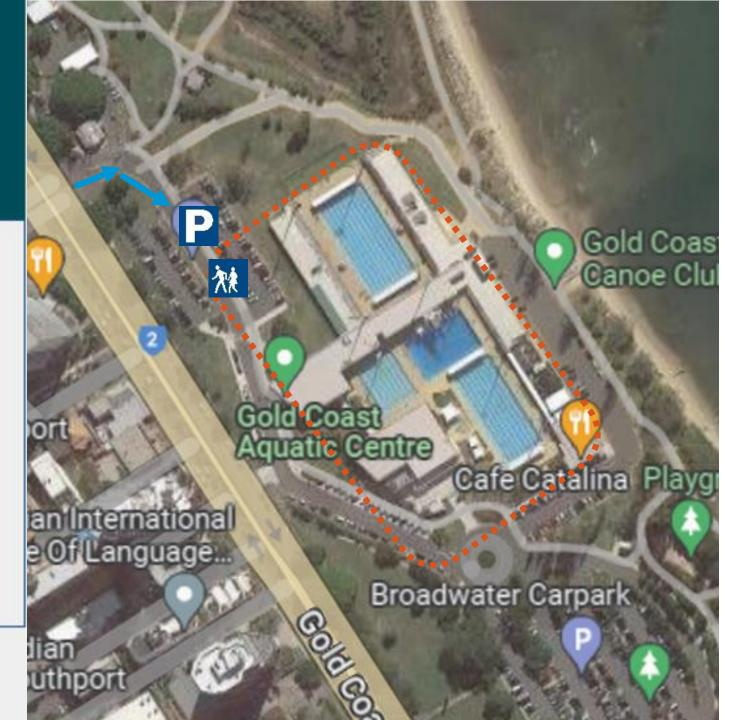
Gold Coast Aquatic Centre Marine Parade Southport QLD 4215

#### **Google Maps Link:**

https://goo.gl/maps/bDZSMqB6 egLT1EVf6









#### **Gold Coast Aquatic Centre Site Map**

#### **LEGEND**



Field of play and warm up



Tournament control meeting



Accreditation check marquee with trestle table and chairs



Access to the Venue



Coaches box



Marshalling



Spectator Stands



Competitor Stands



Competitors Stands (Portable)



Sports Medicine Australia



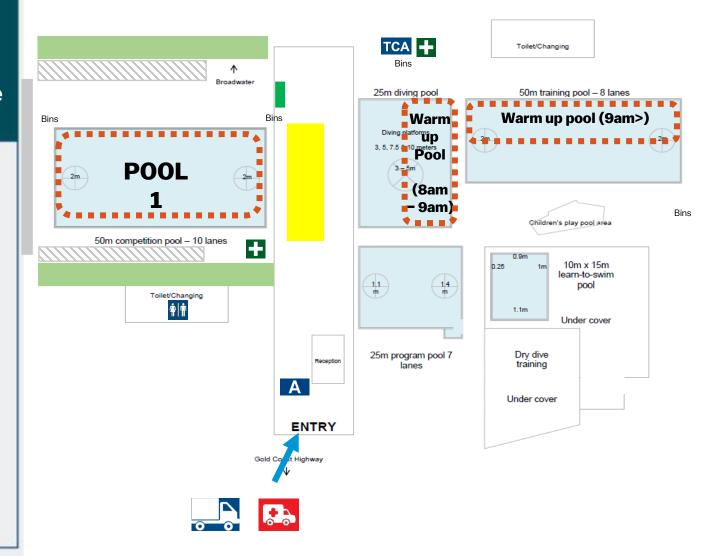
41

Toilets/Changerooms











# Gold Coast Sport & Leisure Centre

Opening Ceremony







## Carrara Indoor Sports Stadium Access Map

#### LEGEND



Field of play



Car Park



Drop off/Pick up zone



Bus Stop



Entrance to the Venue

#### Address:

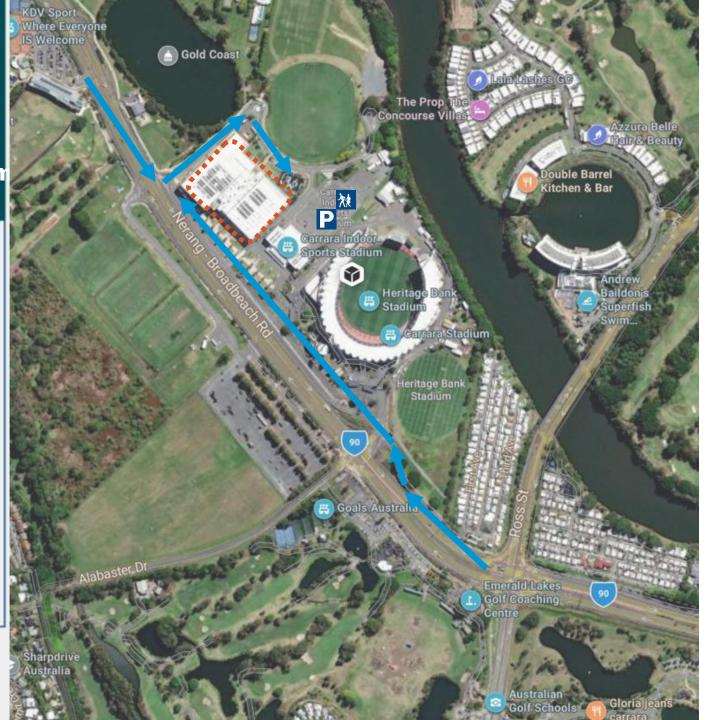
296 Nerang Broadbeach Rd Carrara QLD 4211

#### **Google Maps Link:**

https://maps.app.goo.gl/aA2K1jf VKkeqEePf7









## Carrara Indoor Sports Stadium Site Map (Opening Ceremony)

#### **LEGEND**



Field of play



Tournament control area



Accreditation checks



Access to the Venue



Sports Medicine Australia



Seating



**Drinking Water** 



Canteen/Clubhouse



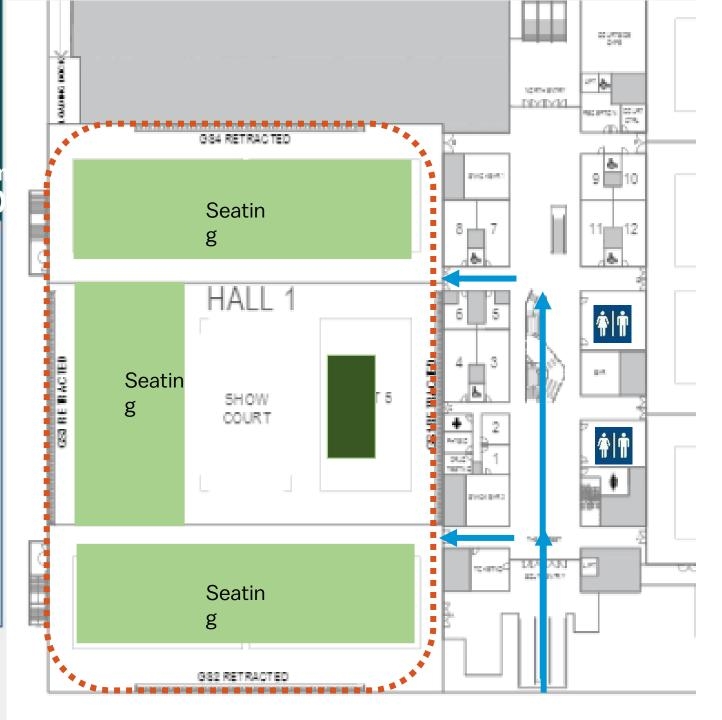
Toilets



Stage









# Broadwater Parklands

## Swimming Championship Experience







### **Broadwater Parklands Access Map**

#### **LEGEND**



Field of play



Car Park



Drop off/Pick up zone



Bus Stop



Entrance to the Venue

#### Address:

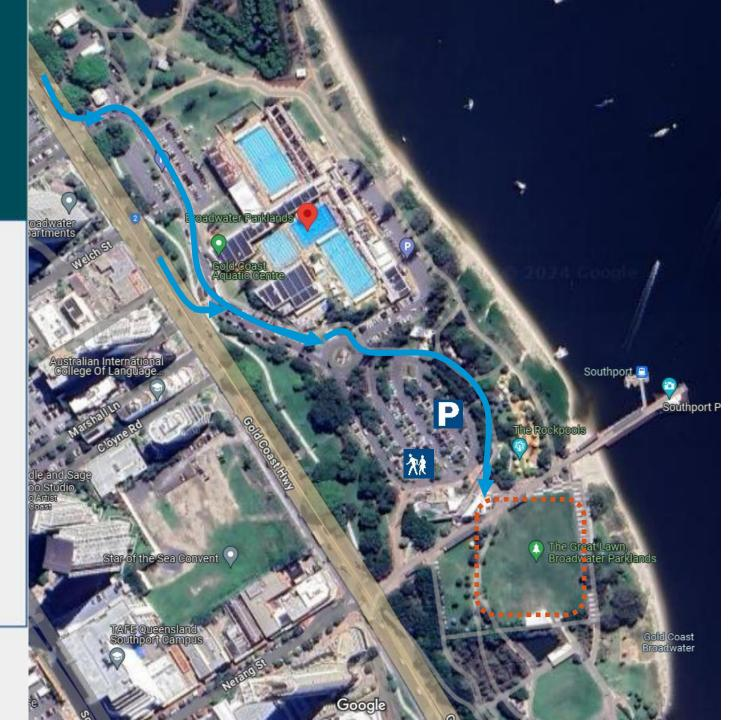
Broadwater Parklands Marine Parade Southport QLD 4215

#### **Google Maps Link:**

https://maps.app.goo.gl/uxXTLwRr J1T5PsyFA









## **Broadwater Parklands Site Map**

#### LEGEND



Indigenous Games



Opening Ceremony Space



Carparking



Access to the Venue



Sports Medicine Australia



**Drinking Water** 



Food



Toilets



Rubbish Bin (School Sport Australia)





Rubbish Bin (Council)

Parent Space





